### **CONTENT PROVISION ROHU 103 IRIS**

# Nyiradony

#### 1. Attractions

#### Gúti church ruins

In the middle of the sprawling Gúti Forest ranging all the way to the outskirts of Nyíracsád, located 25-30 kilometres east of Debrecen, a clearing marked by a sign along the Nyíradony motorway indicates the remains of an Árpád Period settlement. Based on the uncovered base walls, the 8.8-metre long and 6.9-metre wide nave was accompanied by a 5.6-metre long and 4.7-metre wide apse and a 5.6-metre long and 2.9-metre wide sacristy.

The remaining wall sections were divided by narrow window openings with a tapered design inside and outside alike with a width of barely 8 centimetres and height of 71 centimetres. These most likely featured stained glass windows or functioned as hide-less illuminating slits. The bricks fired with straw or brushwood are of good quality, many of which are so-called iron bricks in various colours with a glazed surface.

The monastery of the Gutkeled clan consecrated in honour of the Blessed Virgin was built in the 13th century and remained in use for nearly three hundred years. The Mongol hordes aiding the Turkish forces pillaged the region in 1594, which led to the downfall of the village which was finally abandoned in 1660.

The depopulation sealed the fate of the church. The first archaeological exploration of the church took place in 1975, whilst the conservation works and additions to the ruins were completed by 1995.

Address: 4254 Nyíradony, next to the road to Nyíracsád

GPS coordinates: 47 39.3748 021 55.8964

Opening hours: free to visit



#### Zsuzsi narrow gauge railway memorial site

On 31.08.1977, the MÁV Debrecen Narrow Gauge Railway was shut down and in memory of the removed tracks, a C-50 engine was put on display close to the former Nyíracsád station for the 20<sup>th</sup> anniversary of the line's closure.

The C-50 engine (GV 3784 trck. no.) was sourced from the MÁV Balatonfenyves station after external renovation. The site is located close to the road connecting Nyíracsád with Nyíradony, after the village of Asszonyrész, to the right in a bus driveway at the edge of the Gúti Forest.

For the 30<sup>th</sup> anniversary, the so-called Zsuzsi Engine collective carried restoration painting and upkeep works on the engine.

The Zsuzsi engine is dear to the people of Nyíracsád, who supported the previous plans to restore the line.

Address: 4254 Nyíradony, next to the road to Nyíracsád

GPS coordinates: 47 39.0265 021 56.2763

Opening hours: free to visit



### Roman Catholic church

The church was built in 1824 on the corner of Kossuth utca and Deák Ferenc utca.

Address: 4254 Nyíradony, Kossuth utca 45.

Telephone: +36 52 203 689

GPS coordinates: 47 41.3737 021 54.6870

Opening hours: no information



#### Saint Michael Greek Catholic church

The tower of the single-nave Bohemian vaulted church is a subsequent addition to the structure. The building was reconstructed in 1812. Its furnishing and pictures have a unified look despite the fact that they originate from different time periods.

Address: 4254 Nyíradony, Árpád tér 1.

Telephone: +36-30-457-3915 Papp Miklós parochial vicar


E-mail: pappmd54@gmail.com

GPS coordinates: 47 41.4889 021 54.3397

Opening hours:

Liturgy: Sundays 8:00, 10:00 am, 6:00 pm

Weekdays: 7:30 am, 6:00 pm



### **Harangi Imre Event Hall**

The event hall hosts a range of various events. Additionally, it also caters to those seeking exercise, as it features a swimming pool, fitness room, gym, massage services, sauna, solarium, gymnasium and tennis courts!

Address: 4254 Nyíradony, Millenniumi sétány 1.

Telephone: +36 20 565 2303

GPS coordinates: 47 41.3966 021 54.0427

Opening hours: Monday-Friday 1:00 pm – 9:00 pm, Weekends: 7:00 am – 9:00 pm.



# Dinnyési Lookout Tower

The lookout tower is located approx. 500 m from the motorway between Nyírlugos and Nyíradony and can be accessed via a dirt road.

Address: 4254 Nyíradony, beyond the city limits

GPS coordinates: 47 41.1020 021 58.0447

Opening hours: free to visit



# 2 Restaurants, Fast food restaurants, confectioneries Fenyves Inn Nyíradony

The most popular and highest quality establishment of Nyíradony on the side of the city closer to Debrecen.

Address: 4254 Nyíradony, Debreceni út 98.

Telephone: +36 70 931 2334

GPS coordinates: 47 41.0776 021 53.4523

Opening hours:

Every day 6:00 am – 10:00 pm



### Vénszarvas Restaurant Nyíradony

The restaurant was recently re-opened, yet there is no information on the food and quality of services.

Address: 4254 Nyíradony, Hunyadi utca 23.

Telephone: +3652 204 115

GPS coordinates: 47 41.6668 021 54.2683

Opening hours:

Monday-Friday: 10.00 am – 8:00 pm

Saturday: 11:30 am - 8:00 pm Sunday: 11:30 am - 4:00 pm



### Rózsa Restuarant

A restaurant located in the city centre. Address: 4254 Nyíradony, Árpád tér 4-5.

Telephone: +3652 204 397

GPS coordinates: 47 41.4426 021 54.2574

Opening hours:

Monday-Saturday 7:00 am - 8.30 pm

Sunday 9:30 am – 7:30 pm



# Grill, Gyros and Salad Bar

Fast and delicious dishes at affordable prices. Address: 4254 Nyíradony, Kossuth utca 17.

Telephone: +3620 4259634 GPS: 47 41.4195 021 54.4893

Opening hours: Monday-Sunday: 10.00 am – 8:00 pm



#### Bárka Pizza

Pizzeria

Address: 4254 Nyíradony, Kossuth utca 15.

Telephone: +36 20 408 2329

GPS coordinates: 47 41.4166 021 54.4988

Opening hours: Monday: closed

Tuesday-Thursday: 11:00 am - 8:00 pm Friday-Saturday: 11:00 am - 9:00 pm

Sunday: 11:00 am – 8:00 pm



# **Benes Confectionery**

Quality confectionery offering pastries and coffee.


Address: 4254 Nyíradony, Kossuth utca 6.

Telephone: +36 52203 053

GPS coordinates: 47 41.4372 021 54.3886

Opening hours: Monday-Tuesday: Closed, Wednesday-Saturday 9:00 am - 5:00 pm, Sunday

9:00 am - 1:00 pm



# **Ice Cream Parlour & Confectionery**

A small confectionery located close to the city centre offering quality services.

Address: 4254 Nyíradony, Debreceni utca 2.

Telephone: +36 52 203 056

GPS coordinates: 47 41.3927 021 54.2014

Opening hours: Monday-Sunday 8:00 am – 8:00 pm



# 3 Grocery Stores, Bakeries

REÁL ABC, Kujbus-Food Kft. Privát ABC Grocery Store

Address: 4254 Nyíradony, Árpád utca 11. GPS coordinates: 47 41.5931 021 54.3172

Opening hours:

Monday: 6:00 am - 6:00 pm Tuesday: 6:00 am - 6:00 pm Wednesday: 6:00 am - 6:00 pm Thursday: 6:00 am - 6:00 pm Friday: 6:00 am - 6:00 pm Saturday: 6:00 am - 5:00 pm

Sunday: closed



# **Tobacconist**

Address: 4254 Nyíradony, Árpád utca 11. GPS coordinates: 47 41.5931 021 54.3172

Opening hours:

Monday-Saturday: 6:00 – 8:00 pm

Sunday: 7:00 am – noon



# PRÍMA Nyíradony

Address: 4254 Nyíradony, Árpád Tér 8. GPS coordinates: 47 41.3933 021 54.2293

Opening hours:

Monday-Saturday 6:00 am – 8:00 pm, Sunday: 7:00 am – 2:00 pm



# Szilágyi Bakery

Address: 4254 Nyíradony, Kossuth utca 10.

Telephone: +36 20 352 2895

GPS coordinates: 47 41.5930 021 54.3176

Opening hours:

Monday-Friday: 6:00 am – 7:00 pm

Saturday: 6:00 am – 1:00 pm

Sunday: Closed



# Szilágyi Shopping Centre

Address: 4254 Nyíradony, Kossuth utca 14.

Telephone: (20) 365 2669

GPS coordinates: 47 41.4342 021 54.4057

Opening hours:

Monday-Saturday: 5:00 am – 9:00 pm

Sunday: 6:00 am - 6:00 pm



### Privát max Tobacconist

Address: 4254 Nyíradony, Kossuth utca 17.

Telephone: 06 30 349 5425

GPS coordinates: 47 41.4286 021 54.4403

Opening hours: Monday-Saturday 5:00 am – 9:00 pm, Sunday 8:00 am – 4:00 pm



# City Market

Address: 4254 Nyíradony, Ady Endre utca GPS coordinates: 47 41.4411 021 54.3684

Opening hours: Wednesday, in the winter months 7:00 am - 5:00 pm, in the summer months

6:00 am - 6:00 pm



#### Vas-Technical hardware store

Bicycle parts, equipment, repair devices, tools.

Address: 4254Nyíradony, Kossuth u. 18.

Telephone:(52) 593 096

GPS coordinates: 47 41.4196 021 54.4823

Opening hours:

Monday-Friday: 7:00 am - 6:00 pm

Tuesday: 7:00 am - 6:00 pm, Saturday: 7:00 am - 1:00 pm, Sunday: Closed



# Auto store and tyre service centre

Address: 4254 Nyíradony, Árpád út 3.

Telephone: (20) 953 5694

GPS coordinates: 47 41.5326 021 54.3286

Opening hours: Monday-Friday 8:00 am – 5:00 pm





# 4 Bank branch offices

#### **OTP Bank**

Address: 4254 Nyíradony, Árpád tér 6.

Telephone: +36 40 366 388, +36 1 366 6388 GPS coordinates: 47 41.4352 021 54.2469

Opening hours:

Monday: 8:30 – 11:30 am, noon – 5:00 pm

Tuesday: 8:30 am – 1:30 pm Wednesday: 1:00 – 5:00 pm Thursday: 8:30 am – 1:30 pm Friday: 8:30 am – 12:30 pm



#### Tiszántúli Takarék

Address: 4254 Nyíradony, Árpád tér 12.

Telephone: +36 52 203050

GPS coordinates: 47 41.4350 021 54.3036

Opening hours:

Monday: 7:30 am - 5:00 pmTuesday: 7:30 am - 4:00 pmWednesday: 7:30 am - 4:00 pmThursday: 7:30 am - 4:00 pmFriday: 7:30 am - 2:30 pm



# Nyíradony post office

Address: 4254 Nyíradony, Árpád utca 10.

Telephone: +36 52 203 042

GPS coordinates: 47 41.5930 021 54.3176

Opening hours:

Monday: 8:00 am - 4:00 pmTuesday: 8:00 am - 4:00 pmWednesday: 8:00 am - 6:00 pmThursday: 8:00 am - 4:00 pmFriday: 8:00 am - 4:00 pm



# 5 ATMs

# Tiszántúli Takarék

Address: 4254 Nyíradony, Árpád tér 12. GPS coordinates: 47 41.4350 021 54.3036

Opening hours: non-stop



# **OTP Bank**

Address: 4254 Nyíradony, Árpád tér 6. GPS coordinates: 47 41.4352 021 54.2469

Opening hours: non-stop



#### **6 Pharmacies**

#### Szent Háromság Pharmacy

Address: 4254 Nyíradony, Árpád tér 11.

Telephone: +36 52 203 023

GPS coordinates: 47 41.4429 021 54.3146

Opening hours:

Monday: 8:00 am - 12:30 pm, 1:00 - 5:30 pm Tuesday: 8:00 am - 12:30 pm, 1:00 - 5:30 pm Wednesday: 8:00 am - 12:30 pm, 1:00 - 5:30 pm Thursday: 8:00 am - 12:30 pm, 1:00 - 5:30 pm Friday: 8:00 am - 12:30 pm, 1:00 - 5:30 pm



# 7 Doctor's Offices, Medical On-call Services

#### **Health Centre**

Address: 4254 Nyíradony, Kossuth utca 4.

Telephone: 52/204-325

GPS coordinates: 47 41.4411 021 54.3684

Opening hours:

#### **General Practitioners**

District I: Dr. István Várkuli Telephone: +36 52 204 324

Office hours:

Monday, Wednesday, Friday: morning: 8:00 – noon Tuesday, Thursday: afternoon: noon – 4:00 pm

District II: Dr. Péter Vonház Telephone: 52/ 204-325

Office hours:

Monday, Wednesday, Friday - afternoon: noon – 4:00 pm

Tuesday, Thursday - morning: 8:00 am - noon

#### **Pediatricians**

District I: Dr. Márta Balogh Telephone: +36 52 203 022

#### **Dentists**

District I: Dr. János Kemecsei Telephone: +36 52 204 327

Office hours:

Monday: 7:00 am - 1:00 pm Tuesday: 7:00 am - 1:00 pm Wednesday: 1:00 pm - 7:00 pm Thursday: 7:00 am - 1:00 pm Friday: 7:00 am - 1:00 pm

District II: Dr. Zita Schiller Telephone: +36 30 300 7639

Office hours:

Monday: 7:30 am - 1:30 pm Tuesday: 12:30 pm - 6:30 pm Wednesday: 8:00 am - 2:00 pm Thursday: 12:30 pm - 6:30 pm Friday: 7:30 am - 1:30 pm



#### Nyíradony Municipal Government Central Medical On-call Services

Address: 4254 Nyíradony, Kossuth u. 4.

Telephone: +36 52 203 022

GPS coordinates: 47 41.4411 021 54.3684

Opening hours:

Workdays: 4:00 pm - 8:00 am

Weekends and holidays: 00:00 - midnight

#### 8 Miscellaneous

#### City Hall, Registration Office

Comprehensive administrative services, information during working hours when necessary

Address: 4254 Nyíradony, Árpád tér 1.

Telephone: 06-52-203-001

GPS coordinates: 47 41.4720 021 54.2761

Opening hours: Monday-Thursday 8:00 am – 4:00 pm, Friday 8:00 am – 2:00 pm



# **Police Headquarters**

Address: 4254 Nyíradony, Árpád tér 4.

Telephone: 52/203-010

GPS coordinates: 47 41.4302 021 54.2381

Opening hours: non-stop



# Nyírbéltek

#### 1 Attractions

#### Birth of the Mother of God Greek Catholic church

The time of the establishment of the parish is unknown, with its priest first mentioned in 1686. Following the Rákóczi War of Independence, the Kállay family settled a large Greek Orthodox population in the area. Its church was built in 1734 – according to the subsequent documentation – as an adobe structure covered with shingles, consecrated by vicar Mihály Olsay and fitted with the necessary trappings. The construction of the new stone church commenced between 1780 and 1785, funded by the faithful. According to other sources, the church was only completed in 1794. The condition of the Baroque church deteriorated to such an extent by the early 20<sup>th</sup> century that it required major restoration that was carried out in 1913. The Baroque vault was demolished and a flat ceiling was raised instead before expanding the nave towards the east, creating a new apse and sacristy. The murals were painted by Gyula Ádám in 1917. The iconostasis was carved by János Guczogó in the late 19<sup>th</sup> century with images painted by Kornél Gyula Fenczik. The mural was restored in 1956 and the wooden fittings were repeatedly restored. In the 1970s, the apse was further expanded in the northern direction. The outer eastern wall of the expanded structure and the sacristry feature Zsolt Makláry's frescoes of Christ on the Throne and the Mother of God.

Address: 4372 Nyírbéltek, Széchenyi István u. 37.

Telephone: (42) 389 291

GPS coordinates: 47 41.8499 022 07.6174

Opening hours - mass Monday-Saturday: 8:00

Sunday: 10:00 am and 3:00 pm



# 2 Restaurants, Fast food restaurants, confectioneries

\_

# 3 Grocery Stores, Bakeries

# **Ani Grocery Store**

Address: 4372 Nyírbéltek, Vasvári Pál utca 19. GPS coordinates: 47 42.0138 022 08.2166

Opening hours:

Weekdays: 6:00 - noon, 2:00 pm - 6:00 pm

Saturday: 6:00 am – noon

Sunday: closed





### **Alfi Grocery Store**

Address: 4372 Nyírbéltek, Ady E. u. 2.

Telephone: 06 42 388 327

GPS coordinates: 47 42.0673 022 07.8289

Opening hours:

Monday-Friday: 6:30 am - 6:30 pm

Saturday: 6:30 am – 3:00 pm Sunday: 6:30 am – 1:00 pm



### Agro Bogát Kft. Petrol Station and Shop

Address: 4372 Nyírbéltek, Vasvári Pál utca 60.

Telephone: 06 42 286 271

GPS coordinates: 47 42.4897 022 07.7698 Opening hours: Every day 6:00 am – 9:00 pm



### Éden Csemege Grocery Store

Address: 4372 Nyírbéltek Széchenyi István utca 23.

Telephone: 06 42 283 703,

GPS coordinates: 47 41.9637 022 07.6469

Opening hours:

Monday-Friday: 6:00 am – 6:00 pm

Saturday: 7:00 am – noon



### **Coop No. 1 ABC Grocery Store**

Address: Nyírbéltek, Széchenyi utca 28. GPS coordinates: 47 41.9011 022 07.6518

Opening hours:

Monday-Friday: 6:00 am - 5:30 pm

Saturday: 6.00 am - 1:00 pmSunday: 7:30 - 10:00 am



### **Privát Grocery Store and Tobacconist**

Address: 4372 Nyírbéltek, Vasvári Pál utca 25. GPS coordinates: 47 41.7143 022 07.1641

Opening hours:

Monday-Friday: 6:00 am - 6:00 pm

Saturday: 6:00 am - 1:00 pm Sunday: 7:00 - 10:00 am



#### **Technical hardware store**

Address: 4372 Nyírbéltek Bajcsy-Zsilinszky utca 14.

Telephone: +36 (42) 389575

GPS coordinates: 47 42.0451 022 07.6922

Opening hours:

Monday-Friday: 7:30 am - 5:00 pm

Saturday: 7:30 am – noon



### 4 Bank branch offices

#### Tiszántúli Takarék

Address: 4372 Nyírbéltek, Kossuth Lajos u. 16.

Telephone: + 36 (42) 388-400

GPS coordinates: 47 41.7968 022 07.5223

Opening hours:

Monday: 7:30 am – 2:30 pm

Tuesday-Thursday: 7:30 am - 4:00 pm

Friday: 7:30 am – 2:00 pm



## 5 ATMs

### Tiszántúli Takarék ATM

Address: 4372 Nyírbéltek, Kossuth Lajos u. 16. GPS coordinates: 47 41.7968 022 07.5223

Opening hours: non-stop



## **6 Pharmacies**

### Pharmacy

Address: 4372 Nyírbéltek, Széchenyi István u. 6,

Telephone: (42) 389 247

GPS coordinates: 47 42.0409 022 07.7137

Opening hours:

Monday, Wednesday: 8:30 am - 4:00 pmTuesday, Thursday: 8:30 am - 5:30 pm

Friday: 8:30 am – 3:30 pm



# 7 Doctor's Offices, Medical On-call Services

#### **Health Centre**

Address: 4372 Nyírbéltek, Széchenyi u. 6.

Telephone: 42/389-213

GPS coordinates: 47 42.0306 022 07.6989

Opening hours:

Monday, Tuesday, Thursday, Friday: 8:00 am - noon

Thursday: 8:00 am – noon



## 8 Miscellaneous

### **Post Office**

Address: 4372 Nyírbéltek, Széchenyi köz 2.

Telephone: (42) 389-115

GPS coordinates: 47 41.7607 022 07.5351

Opening hours:

Monday-Friday: 8:00 am – noon, 12:30 pm – 4:00 pm



## Nyírlugos

#### 1 Attractions

#### Saint Elizabeth Roman Catholic church

The church named after Saint Elizabeth was last renovated in 2010. The church is a protected historical building.

Address: 4371 Nyírlugos, Bélteki út 2.

Telephone: +36 52 208 040

GPS coordinates: 47 41.6064 022 02.7301 Opening hours - mass: Sunday 10:00 am



#### Nyírlugos Apostles Saint Peter and Paul Greek Catholic church

The Greek Catholic church consecrated in the honour of Saint Peter and Paul was built between 1866 and 1875. The church's special feature is its canopy altar. The church is a protected historical building.

Address: 4371 Nyírlugos, Templom utca 1.

Telephone: +36 42 288 517

GPS coordinates: 47 41.6035 022 02.3488

Opening hours - mass:

Saturday: 5:00 and 6:00 pm Sunday: 7:30 and 10:30 am



#### **Greek Catholic parsonage**

The parsonage built in the 1850 has been fully renovated. Therefore it adheres to 21st century ecclesiastic demands. To this very day, it is still one of the settlement's definitive buildings.

Address: 4371 Nyírlugos, Templom utca 1.

Telephone: (42) 288 107

GPS coordinates: 47 41.6035 022 02.3488

Opening hours: no information

#### **Ethnographic Village Museum**

The previous residential building renovated in exceptional quality in 2011 from European Union funds has been restored as an Ethnographic Village Museum for the present and future generations. The gabled building featuring an arcade and original wooden windows and gable is one of the prettiest buildings of the settlement.

Address: 4371 Nyírlugos, Encsencsi utca 2. GPS coordinates: 47 41.6398 022 02.7170

Opening hours: no information



## 2 Restaurants, Fast food restaurants, confectioneries

Főnix Bar (bar, pizza, gyros)

Address: Nyírlugos 4371, Debreceni utca 36.

Telephone: +3642 459 172

GPS coordinates: 47 41.4427 022 02.0594

Opening hours:

Monday-Thursday: 10:00 am - 10:00 pm

Friday: closed

Saturday: 10:00 am - 1:00 am Sunday: noon - 10:00 pm



### **3 Grocery Stores, Bakeries** Retro ABC Grocery Store

Address: 4371 Nyírlugos, Szabadság tér 3.

Telephone: +36 42 288 967

GPS coordinates: 47 41.5735 022 02.7103

Opening hours:

Monday-Friday: 6:00 am – 6:00 pm

Saturday: 6:00 am – 4:00 pm Sunday: 7:00 am – 1:00 pm



### **Mini Diszkont Grocery Store**

Address: 4371 Nyírlugos, Debreceni út 19. GPS coordinates: 47 41.5901 022 02.4682

Opening hours:

Monday-Friday: 7:30 am – 2:00 pm

Saturday: 7:30 am – 2:00 pm



## Privát K.Sá – Be Grocery Store and Tobacconist

Address: 4371 Nyírlugos, Debreceni út 34. GPS coordinates: 47 41.4856 022 01.9016

Opening hours:

Monday-Saturday: 6:00 am – 7:00 pm

Sunday: 7:00 am - 5:00 pm



## 4 Bank branch offices

#### Tiszántúli Takarék

Address: 4371 Nyírlugos, Bélteki utca 4.

Telephone: +3642 388810

GPS coordinates: 47 41.6328 022 02.7779

Opening hours:

Monday: 7:30 am – 5:00 pm Tuesday: 7:30 am – 4:00 pm Wednesday: 7:30 am – 4:00 pm Thursday: 7:30 am – 4:00 pm Friday: 7:30 am – 2:30 pm

Saturday: Closed Sunday: Closed



### 5 ATMs

### Tiszántúli Takarék

Address: 4371 Nyírlugos, Bélteki utca 4.

Telephone: +3642 388810

GPS coordinates: 47 41.6328 022 02.7779


Opening hours: non-stop



### OTP ATM

Address: 4371 Nyírlugos, Szabadság tér 1. GPS coordinates: 47 41.5363 022 02.6896

Opening hours: non-stop





## **6 Pharmacies**

#### Írisz Pharmacy

Address: 4371 Nyírlugos, Erkel Ferenc utca 8.

Telephone: +36 42 288 139

GPS coordinates: 47 41.4359 022 02.2124

Opening hours:

Monday: 8:30 am - 5:00 pmTuesday: 8:30 am - 5:00 pmWednesday: 8:30 am - 5:00 pmThursday: 8:30 am - 5:00 pmFriday: 8:30 am - 5:00 pm

Saturday: Closed Sunday: Closed



### 7 Doctor's Offices, Medical On-call Services Adult General Practitioner Offices

Address: 4371 Nyírlugos, Erkel Ferenc utca 10.

Telephone: +36 42 288 245

GPS coordinates: 47 41.4276 022 02.2140

Opening hours:

Dr. János Bulátkó general practitioner Monday, Wednesday noon 4:00 pm Tuesday, Thursday, Friday 8:00 am – noon

Dr. Péter Zelenák general practitioner Monday, Wednesday, Friday 8:00 am – noon Tuesday, Thursday noon – 4:00 pm

On-call service:

All hours after regular office hours



## 8 Miscellaneous

#### **Police station**

Address: 4371 Nyírlugos, Debreceni út 2.

Telephone:(42) 288-146

GPS coordinates: 47 41.5626 022 02.3030

Opening hours: non-stop



#### Nyírlugos post office

Address: 4371 Nyírlugos, Templom utca 11.

Telephone: +36 42 288 102

GPS coordinates: 47 41.4284 022 02.5334

Opening hours:

Monday: 8:00 am – noon, 12:30 – 4:00 pm Tuesday: 8:00 am – noon, 12:30 – 4:00 pm Wednesday: 8:00 am – noon, 12:30 – 4:00 pm Thursday: 8:00 am – noon, 12:30 – 4:00 pm

Friday: 8:00 am – noon

Saturday: Closed Sunday: Closed



# Ömböly

#### 1 Attractions

#### Virgin Mary Queen of Heaven Roman Catholic church

Built in 1960 in honour of the Virgin Mary.

Address: 4373 Ömböly, Rákóczi Ferenc utca 12.

Telephone: +36 52 203 689

GPS coordinates: 47 42.0292 022 12.8047

Opening hours: no information



#### The Transfiguration of the Lord Greek Catholic church

The new church built in Ömböly in 2001 – from the donations of Ökocentrum Rt. and based on the plans of Péter Deme – was consecrated on 4 June by the county bishop in honour of the Transfiguration of our Lord. The images of its iconostasis were painted by Mihai Pascariu.

Address: 4373 Ömböly, Rákóczi Ferenc utca

Telephone: +36 42 389 291

GPS coordinates: 47 41.9763 022 12.8191 Opening hours - mass: Sunday: 8:00 am







## Ömböly – national border crossing

Address: Ömböly

GPS coordinates: 47 41.2875 022 13.5627

Opening hours:

Saturdays: 8:00 am – 6:00 pm







## 2 Restaurants, Fast food restaurants, confectioneries

-

# 3 Grocery Stores, Bakeries

Kiss András grocery and liquor store

Address: 4373 Ömböly, Lenin utca 1.

Telephone: (42) 389-141

GPS coordinates: 47 41.8865 022 12.8021

Opening hours:

Monday-Sunday: 6:00 am – 9:00 pm





# 4 Bank branch offices

\_

5 ATMs

\_

**6 Pharmacies** 

7 Doctor's Offices, Medical On-call Services

-

8 Miscellaneous

# Bátorliget

## 1 Attractions

#### **Calvinist church**

The church was built in the 20th century. The church's two ministers were unable to complete the construction as both of them were punished by being moved to a different town. The church never featured benches, only chairs until 1998. The congregation of St. Gallen in Switzerland donated the benches for the church. The church's full-scale renovation was carried out between 1993 and 2001.

Address: 4343 Bátorliget, Kossuth utca 1/a.

Telephone: +3642 350 546

GPS coordinates: 47 45.7910 022 16.2338

Opening hours:-





## The Birth of John the Baptist Greek Catholic church

The church was established in 1943 with birth registers dating back to 1944. The current church was built around 2004-2005 with a steel bell-gable next to the church.

Address: 4343 Bátorliget, Rákóczi utca 34. GPS coordinates: 47 45.7432 022 16.3429

Opening hours - mass

Monday-Saturday: 7:00 am

Sunday: 11:00 am



## Fényi Forest

The forest covers an area of 297 hectares. The trees mark the final remains of the cleared Nyírség forests. The features of the area include Festuco rupicolae – Quercetum roboris oaks, Trollius europaeus, military orchard, martagon lily and white helleborine flowers, oak, ash, elm trees, open steppe oak, Salici pentandrae-Betuletum and steppe sand.

Address: 4343 Bátorliget, south-east of Bátorliget

Telephone: +3652 529 920

GPS coordinates: 47 44.8069 022 16.1901

Opening hours: The edge of the forest is free to visit, yet the centre of the forest is off limits

for visitors.





## Bátorliget Primeval Bog, Museum and Pasture

The over 50-hectare primeval bog of Bátorliget is a specially protected nature preserve which can only be visited with advanced permission with a guide and along a designated nature trail.

Address: 4343 Bátorliget, Bajcsy-Zsilinszky utca 12.

Telephone: +3630 3838636

GPS coordinates: 47 46.0640 022 15.6355

Opening hours:

from 2 May – 30 September: Tuesday-Sunday: 10:00 am – 4:00 pm

October - end of April: closed

Guided tours available on appointment made in advance



#### **Bátorliget Guest Lodging**

The Bátorliget Guest Lodging is adjacent to the nature preserve. The three, highly different biological environments – Primeval bog, Fényi Forest, steppe – lend a peculiar charm to the area. The facility can provide comfortable lodging and meals for 120 people – or 81 people in the case of winter lodgings – for families, friends or other groups. Additionally, the lodging has a bicycle rental service.

Address: 4343 Bátorliget, Rákóczi utca 35.

Telephone: +3620 5711373

GPS coordinates: 47 45.7575 022 16.3774 Opening hours: Open throughout the year





# 2 Restaurants, Fast food restaurants, confectioneries

Bar

Address: Bátorliget, Petőfi Sándor utca 6.

Telephone:

GPS coordinates: 47 45.4020 022 16.3237

Opening hours:

Every day 6:00 am – 9:00 pm



## 3 Grocery Stores, Bakeries REÁL pont Éva ABC Grocery Store

Address: Bátorliget, Rákóczi utca 16.

Telephone:-

GPS coordinates: 47 45.6269 022.16.2985

Opening hours

Monday-Friday: 6:00 am – 6:00 pm

Saturday: 6:00 am – 2:00 pm

Sunday: closed



## 4 Bank branch offices

\_

## 5 ATMs

\_

## **6 Pharmacies**

-

## 7 Doctor's Offices, Medical On-call Services

Adult Physician and Pediatrician doctor's offices

Address: 4343 Rákóczi köz 19. Telephone: +36-30-365-9449

GPS coordinates: 47 45.6511 022 16.3104

Opening hours:

Monday: 9:00 – 11:00 am Tuesday: noon – 3:00 pm Wednesday: noon – 2:00 pm Thursday: on-call service Friday: noon – 2:00 pm





#### **Medical On-call Services**

Nyírbátor Central Medical On-Call Service (Édesanyák útja 3.)

## 8 Miscellaneous

#### **Bátorliget Post Office**

Address: 4343 Bátorliget, Rákóczi utca 10.

Telephone: +36 42 749 576

GPS coordinates: 47 45.5386 022 16.2635

Opening hours

Monday: 8:00 am – noon, 12:30 – 2:00 pm Tuesday: 8:00 am – noon, 12:30 – 2:00 pm Wednesday: 8:00 am – noon, 12:30 – 2:00 pm Thursday: 8:00 am – noon, 12:30 – 2:00 pm

Friday: 8:00 am – noon

Saturday: Closed Sunday: Closed



## Szaniszló

#### 1 Attractions

### Nativity of Our Lady Roman Catholic church

The site was home to a medieval parish that disappeared at the time of the Reformation. The parish was restored in 1800. The church was built between 1816 and 1824 and subsequently damaged in the earthquake of 1834. The renovation works were completed in 1841, followed by the expansion of the church in 1925, under the title of Saint George.

Address: 447260 - Sanislău, str. Principalănr. 1096., jud. Satu Mare

Telephone: 0261 821214

GPS coordinates: 47 38.4810 022 19.6760

Opening hours - mass:

Monday, Wednesday, Thursday, Saturday: 7:30 am

Tuesday, Friday, Sunday: 7:00 pm

#### Roman Catholic church

Built in 1768.

Address: DJ196B, Sanislău 447260, Romania

Telephone: +40 744 652 840

GPS coordinates: 47 38.1088 022 29.3842

Opening hours: no information

## 2 Restaurants, Fast food restaurants, confectioneries

-

3 Grocery Stores, Bakeries

-

4 Bank branch offices

\_

5 ATMs

-

6 Pharmacies

-

7 Doctor's Offices, Medical On-call Services

-

8 Miscellaneous

\_

## **Csomaköz**

#### 1 Attractions

### Roman Catholic church (Saint Stephen I parish of Ciumești)

The parish existed as early as the 13th century, yet was dissolved at the time of the Reformation. It served as the filial church of first Mezőfény and then Szaniszló. It again became an independent parish in 1840. The church was rebuilt in 1815 before suffering damage from an earthquake in 1834. The church was renovated in 1854-56. The church's organ was installed in 1867. The altarpiece and three other images were painted by József Mezei. The 15x10-metre ceiling image was painted by Magda Lukácsovits in 1960. The interior of the church was repainted in 1984, whilst its external renovation took place in 1985.

Address: 447262 - Ciumeşti, str. Principalănr. 317., jud. satu Mare

Telephone: 0261 821228

GPS coordinates: 47 39.8175 022 20.3316

Opening hours: no information



#### **Calvinist church**

The church originates from the Middle Ages and has a polygonal apse with massive buttresses supporting the church just as at the corners of the nave. Its original windows were

reconfigured. The entire church has a flat ceiling with a single chancel arch. Its original furnishings were destroyed with only its carved pulpit remaining whilst its former crown was fashioned in 1763 by Zsigmond of the Csomaközy family, named after the settlement. According to the inscription on the inside of the crown, it was replaced during the renovation in 1841 after the earthquake of 1834 by the current crown. The stone wall surrounding the building was most probably also built in the Middle Ages. The wooden tower connected to the western façade of the church, which also functions as a foyer, was built in 1831. The church features no bells.

Address: Csomaköz (Ciumești), Fő utca, nr. cad. 100305, Szatmár County, Romania

GPS coordinates: 47 39.6366 022 20.1081





## **Orthodox church**

The Orthodox church of Csomaköz was built in 1794 and consecrated in honour to archangels Michael and Gabriel.

Address: 47262 Ciumesti, str. Mare 345, jud. Satu Mare

Telephone: 0745-327375

GPS coordinates: 47 40.0159 022 20.2238



2 Restaurants, Fast food restaurants, confectioneries

-

3 Grocery Stores, Bakeries

-

4 Bank branch offices

-

5 ATMs

-

**6 Pharmacies** 

-

7 Doctor's Offices, Medical On-call Services

-

8 Miscellaneous

-

## Bere

## 1 Attractions

#### **Calvinist church**

The church built in the 13<sup>th</sup> century was consecrated in honour of the Holy Spirit. The original floor plan of the small-size building is not known as the eastern sections were demolished and significantly expanded in 1733. This led to the current floor plan of the – now Calvinist – church, which was further expanded in 1830 with a large-size western auxiliary space and a tower connected to the western façade. Explorations of the wall revealed a western chancel – in the location of the current wooden chancel – that was walled up. Researchers also found the remains of murals on the medieval wall surfaces from the 13<sup>th</sup> and 14<sup>th</sup> centuries. The section found in the best condition featured a depiction of the so-called Cloaked Mary.

Address: Bere, 83, village of Csomaköz, Szatmár County, Romania

Telephone: 0745-327375

GPS coordinates: 47 40.1806 022 20.3356



2 Restaurants, Fast food restaurants, confectioneries

-
3 Grocery Stores, Bakeries
-
4 Bank branch offices
-
5 ATMs
-
6 Pharmacies
-
7 Doctor's Offices, Medical On-call Services
-

8 Miscellaneous

# Mezőfény

## 1 Attractions

## Catholic church (Saint Michael parish of Mezőfény)

The old parish dissolved at the time of the Reformation was restored in 1720. The old church was built in the 14<sup>th</sup> century. This was taken over by the Calvinists before restoring it as a Catholic church in 1720. A new church was built in 1743. The current church was built in 1780-1785. The parsonage was added in 1970.

Address: 447135 - Foieni, str. Principalănr. 498., jud. Satu Mare

Telephone: 0261-874620

GPS coordinates: 47 41.8247 022 23.1062







## Milling industry exhibition and Swabian Ethnographic Village Museum

The building of the old mill houses a milling industry exhibition. The exhibit features period steam-engine milling technology, as well as other devices related to the production of flour.

Address: Next to road 196 B at the end of Mezőfény towards Bere.

GPS coordinates: 47 41.6845 022 22.3074





## 2 Restaurants, Fast food restaurants, confectioneries

-

# 3 Grocery Stores, Bakeries

**Ro Coop Universal Grocery Store** 

Address: Strada Careiului, Foieni 447135, Romania

GPS coordinates: 47 41.8511 022 22.9277

Opening hours:

Monday-Friday, 7:00 am – 9:00 pm



## 4 Bank branch offices

**CEC Bank** 

Address: Foieni, LOC. FOIENI NR. 467

Telephone: 0261/874676

GPS coordinates: 47 41.8484 022 22.9489

Opening hours: Monday, Wednesday 9:00 am – 4:30 pm



## 5 ATMs

\_

# **6 Pharmacies**

-

# 7 Doctor's Offices, Medical On-call Services

-

# 8 Miscellaneous

\_

# Nagykároly

## 1 Attractions

## Károlyi Palace

The seven-towered 15th century palace created in the style of 19<sup>th</sup> century Loire palaces featuring bastions, balconies and a moat is the symbol of Nagykároly and currently functions as a museum.

Address: Carei, Bulevardul 25 Octombrienr. 1.

Telephone: 00 40 261 861481

GPS coordinates: 47 41.1423 022 27.9083

Opening hours:

Tuesday-Sunday: 9:00 am - 5:00 pm



Dendrology Park of Nagykároly

In the 1790s, horticulturist György Bode created an "English garden" around the Károlyi Palace, featuring a hothouse for exotic plants. The current state of the gardens was established by 1890. The park covers a 10-hectare area and includes approximately 110 exotic and domestic species, some of which are dendrology rarities cultivated in Romania, whilst others are record-breaking plants due to their size. The attractions include a giant plane tree planted in 1810, with a diameter of 205 cm.

Address: Carei, Bulevardul 25 Octombrienr. 1. GPS coordinates: 47 41.1828 022 27.8246

Opening hours: throughout the year



### **County Hall**

Ferenc Kölcsey was employed as a registrar at the county hall built in the 1830s. Nagykároly served as the seat of Szatmár County until 1920. The county hall was built in 1830. The building was rebuilt and expanded in a secessionist style in 1905, followed by an additional reconstruction in 1926. The building currently houses the IuliuManiu School Group.

Address: Strada Iuliu Maniu 20, Carei 445100, Romania

Telephone: +40 261 862 402

GPS coordinates: 47 41.3243 022 28.0382

Opening hours: the building can only be viewed from outside.



## Birth-house of Margit Kaffka

Not far from the city centre, under Kaffka Margit utca 4, one can find the house where Margit Kaffka, one of the greatest female writers in Hungarian literature and a member of the so-called Nyugat generation was born on 10 June 1880. Her birth-house features a dual-language commemorative plaque. Subsequently, a bust was put on display in memory of the writer in 1999. The bust is the work of Árpád Deák and is found in the city's central park.

Address: Nagykároly, Strada Kaffka Margit 4.

GPS coordinates: 47 41.1331 022 28.1054

Opening hours: the building can only be viewed from outside.



## Kaffka Margit square

Address: Nagykároly, Strada Kaffka Margit GPS coordinates: 47 41.1077 022 28.0548

Opening hours: not relevant



### Calvinist church - statue of Gáspár Károli

The Calvinist church was built between 1746 and 1752 and reconstructed between 1792 and 1800. The church grounds feature the statue of Gáspár Károli. The statue is the work of Árpád Deák and the site also features a commemorative plaque from 1929. Gáspár Károli, originally known as Gáspár Radics, was born in Nagykároly in 1529. As a Calvinist minister, he prepared the first complete Hungarian translation of the Holy Bible.

Address: Nagykároly, Strada Ţibleş

GPS coordinates: 47 41.1061 022 27.5978



#### Aranyszarvas Inn

As commissioned by Count György Károlyi, Miklós Ybl prepared the inn according to the design of the count's family architect in 1838. In 1846, famous Hungarian poet Sándor Petőfi spotted his love and future muse, Júlia Szendrey from the window of the inn as she was strolling through the courtyard of Térey house, which was opposite the inn. The inn was reconstructed in the 1850s, based on Miklós Ybl's plans, before it functioned as the town hall. The building was also previously used as border guard barracks. The building has been used as the Mayor's Office since 2014.

Address: Str. 1 Decembrie 1918, 17, Carei, Satu-Mare, 445100, Carei 445100

Telephone: +40-261-861-660

GPS coordinates: 47 41.2631 022 27.7760

Opening hours: According to the opening hours of the municipal government.



## **Piarist monastery**

The former Piarist monastery was built in 1727. The structure was reconstructed after the earthquake of 1834 in 1861-63 under the supervision of Miklós Ybl, followed by the addition of a second floor in 1889. The building currently functions as a children's home operated by the Piarist nuns.

Address: Str. 1 Decembrie 1918 4.

GPS coordinates: 47 41.1888 022 27.8658

Opening hours: the building can only be viewed from outside.



### Saint Joseph Calasanz Roman Catholic church and parish

The Saint Joseph Calasanz church is also known as the "Great Church of Nagykároly". The building has close ties to the history and faith of the city and its environs. The first written document mentioning the Catholic church of Nagykároly dates from 1264. In 1727, Piarists settled in Nagykároly and took over the management of the parish, under the support of Count Sándor Károlyi. The construction of the current church commenced in 1769. After the state dissolution of the monastic orders in 1949, the Piarist monks led the parish as diocese priests until the death of the last Piarist vicar, Dr. László Gyulai in 1983. The church was renovated in 1986-88 and subsequently in 2013. The restoration of the exterior of the church took place in 2016.

Address: 1 Decembrie 1918 u. 54.

Telephone: 0771-403183

GPS coordinates: 47 41.3471 022 27.7200






#### Archangels Michael and Gabriel Orthodox church


The Greek Catholic church was built in 1738, on the site of a previous wooden church for Ruthenian Greek Catholics at the expense of Demeter Rácz, governor of the Károlyis. Its unique floor plan and façade was most likely modelled after the church of Máriapócs. The earthquake of 1834 greatly damaged the structure along with the Romanian church next to it. The iconostasis features the works of János Hippo from 1857.

Address: Jókai utca (Str. Doina) 24.

Telephone: 0040-261-863-975

GPS coordinates: 47 40.9719 022 28.1905





## Saint Demetrius Orthodox church

Address: E671 Carei 445100 Telephone: +40 261 865 856

GPS coordinates: 47 40.9747 022 28.2022

Opening hours - mass:

Sunday: 8:00 am

Monday: 6:00, 7:00 pm Wednesday: 6:00 pm Friday: 6:00 pm Saturday: 10:00 am



# Október 25. Square

Address: Bulevardul 25 Octombrie, Carei GPS coordinates: 47 40.9409 022 28.1351

Opening hours: all day long





#### **Archangel Michael church**

The Greek Catholic church built in 1739 was seriously damaged during the 1834 earthquake, yet the congregation quickly restored the building. An additional round of renovation works became necessary by 1888 and the pulpit and altar were most probably procured at this time as well, along with the decorative painting of the dome. The windows of the northern and southern walls of the nave facing the main entrance were most probably walled up during the 19<sup>th</sup> century reconstruction works as well, along with the southern side-entrance and the southern stairwell leading to the chancel behind the southern tower. The latest round of renovation works were completed in 1967 and 1973.

Address: Strada Doina 24, Carei 445100,

Telephone: +40 261 863 975

GPS coordinates: 47 41.2201 022 28.0712



#### Our Lady of Fatima Roman Catholic church

It appeared necessary to build a new church in the block-building quarter created in the 1970s. This only became possible after the political changes took place. The construction commenced in 1991, based on plans designed by engineer Tibor Günther. The furnishings of the sanctuary were designed by Magda H. Lukácsovits. The Fatima statue was a grant of the World Apostolate of Fatima. The church was consecrated on 12 October 1996 by Bishop Pál Reizer and two years later, it was consecrated as the diocese's church of worship. On 1 August 1999, the church was raised to a parish status. On 23 September 1999, the site became the Romanian World Apostolate of Fatima centre.

Address: Calea Mihai Viteazul 22, Carei 447080

Telephone: +40 261 861 550

GPS coordinates: 47 41.0020 022 28.5226


Opening hours - mass Monday: 7:00 am

Tuesday, Wednesday: 7:00 pm Thursday: 9:00 am, 7:00 pm

Friday: 7:00 pm Saturday: 7:30 am

Sunday: 8:30, 10:00 am, 7:00 pm






#### **Synagogue**

The structure was completed in 1866. The small synagogue was raised next to the original building in 1890. The old, grand (Orthodox) synagogue hasn't been used since the early 1990s and the new Neolog synagogue was reconstructed several times and is currently unused.

Address: Strada Progresului, Carei 445100, Romania

GPS coordinates: 47 41.0968 022 27.7792

Opening hours: the caretaker lives in the house next door.




#### Saint Andrew Romanian Greek Catholic church

Since 2005, the liturgy has been celebrated in the new church consecrated to Saint Andrew the Apostle and its construction was completed after 12 years of work. The church was almost solely built through the financial donations of the faithful, with the help of foreign donations.

Address: Strada Ignişului, Carei 445100

Telephone: +40 261 865 847

GPS coordinates: 47 40.7747 022 28.1144





# 2 Restaurants, Fast food restaurants, confectioneries Mátyás Inn

Address: Strada Kölcsey Ferenc 8, Carei 445100, Romania

Telephone: 077-1-526-681

GPS coordinates: 47 41.2148 022 27.8676

Opening hours: Monday-Friday: 9:00 am – 10:00 pm

Saturday: 9:00 am – midnight



## Restaurant Nostalgia

Address: 1 Decembrie 1918 NR 5, Carei 445100, Romania

Telephone: +40 751 199 965

GPS coordinates: 47 41.1423 022 27.9083

Opening hours:

Monday-Saturday: 8:00 am - 11:00 pm

Sunday: noon – 11:00 pm



## Pizzeria Grande

Address: 1 Decembrie 1918 NR 5, Carei 445100, Romania

Telephone: +40 748 030 831

GPS code: 0040

GPS coordinates: 47 41.1982 022.27.8136

Opening hours:

Monday-Thursday, Sunday: 8:00 am – 11:00 pm

Friday: 8:00 am – midnight



## Market

Address: Market, Strada Cimitirului, Carei 445100, Romania GPS coordinates: 47 40.7446 022 27.9762



# Taverna Café (Bar și restaurant Taverna)

Address: Calea Mihai Viteazul 43, Carei 445100

Telephone: +40722 240 773

GPS coordinates: 47 41.0105 022 28.5694

Opening hours: Monday-Friday: 7:00 am – 11:00 pm



#### La Boheme Café

Address: Str. 1 Decembrie 1918 NR 24, Carei 445100, Romania

Telephone: +40 361 410 768

GPS coordinates: 47 41.1530 022 27.9115

Opening hours: Monday-Saturday: 7:30 am – 11:30 pm

Sunday: 8:00 am – 11:00 pm



## L'Art Bistro Café

Address: Strada 1 Decembrie, nr2, Careii, Satu Mare, Romania

Telephone: +40 756 054 279

GPS coordinates: 47 41.0248 022 28.1548

Opening hours: Monday-Saturday: 8:00 am – 11:00 pm

Sunday 10:00 am – 11:00 pm





## Cofetăria Reitler Confectionery

Address: Strada Iuliu Maniu nr.2, Nagykároly 445100

Telephone: +40 757 576 726

GPS coordinates: 47 41.3407 022 27.8170

Opening hours:

Monday-Friday: 8:00 am – 9:00 pm

Sunday: 9:00 am – 9:00 pm





## **Fashion Café**

Address: 1Decembrie 1918 Nr. 16 445100 Nagykároly

Telephone: +40 752 577 169

GPS coordinates: 47 41.1236 022 27.9926

Opening hours:

Monday: 7:00 am – 5:00 pm

Tuesday-Friday: 7:00 am - 11:00 pm

Saturday: 7:00 am - 4:00 amSunday: 8:00 am - 3:00 am



## **Bancobet Café**

Address: 1Decembrie 1918 Nr. 16, Careii, Satu Mare, 445100

Telephone: +40 361 881 034

GPS coordinates: 47 41.1182 022 28.0178

Opening hours: Monday-Friday: 8:00 am – midnight

Saturday: 8:00 am - 2:00 am



#### Pizzeria-Restaurant Alibaba

Address: 1 Decembrie 1918 Nr.14, Careii, Satu Mare, 445100

Telephone: +40261 861 602

GPS coordinates: 47 41.1209 022 28.0271

Opening hours:

Monday-Thursday: 8:00 am - 10:00 pm

Friday: 8:00 am – midnight Saturday: 9:00 am – midnight



# City Kebab

Address: Calea Mihai Viteazul 2, Carei 445100

Telephone: +40 758 288 342

GPS coordinates: 47 41.0183 022 28.3410

Opening hours:

Monday-Saturday: 9:30 am – 11:00 pm



## **Times Café**

Address: Strada Kaffka Margit 1, Carei 445100

Telephone: +40 761 132 280

GPS coordinates: 47 41.1146 022 28.0999

Opening hours:

Monday-Friday: 7:30 am – 11:30 pm

Saturday: 8:00 am – midnight Sunday: 9:00 am – 11:30



# **Restaurant Central (restaurant)**

Address: Str. 1Decembrie 1918 Nr. 6, Carei

Telephone: 0040-361800805

GPS coordinates: 47 41.0665 022 28.1277

Opening hours:

Every day 8:00 am – 10:00 pm





## Taxi-Bor-Billiard

Address: Vasile Lucaciu nr.1, Carei 445100 GPS coordinates: 47 41.0557 022 28.1681

Opening hours:

Monday-Friday: 7:00 am – 9:00 pm

Saturday: 8:00 am – 8:00 pm



# **BettyIce Ice Cream Parlour**

Address: Piața Avram Iancu, Carei 445100 GPS coordinates: 47 40.9862 022 28.1830



## **Kaufland Grill**

Address: Calea Mihai Viteazul 16-18., Carei 445100

Telephone: +40 800 080 888

GPS coordinates: 47 40.9564 022 28.4342

Opening hours:

Monday-Saturday: 8:00 am – 9:00 pm

Sunday: 8:00 am – 9:00 pm



#### Siesta Presso Café

Address: Strada Doina 15, Carei 445100,

Telephone: +40 741 021 737

GPS coordinates: 47 41.3243 022 28.0382

Opening hours:

Monday-Thursday: 8:00 am – midnight Friday-Saturday: 8:00 am – 4:00 am

Sunday: 8:00 am – midnight



## Coferaria Daniel Café

Address: Str. Mihai Viteazul nr.5, Carei 445100

Telephone: +40261 759 520

GPS coordinates: 47 41.0103 022 28.3856

Opening hours:


Monday-Saturday: 7:00 am – 8:00 pm

Sunday: 8:00 am – 8:00 pm



# Vegas Café

Address: Iuliu Maniunr 2, Carei 445100 GPS coordinates: 47 41.3375 022 27.7765



# Cristi&Orsi (Hamburger stand)

Address: Parcul Romei 46., Carei 445100 GPS coordinates: 47 41.3028 022 27.7561



#### Cafe Bar

Address: Str. 1 Decembrie 1918, Carei, Satu-Mare, 445100, Carei

GPS coordinates: 47 41.2715 022 27.7732

Opening hours: no information



#### **FastFood**

Address: Piața AvramIancu 6, Careii, Satu Mare, Romania 445100

GPS coordinates: 47 41.0081 022 28.2948

Opening hours: no information



# **3 Grocery Stores, Bakeries Drini Bakery**

Fresh baked goods

Address: Carei, 445100, str. 1 Mai

GPS coordinates: 47 40.9945 022 28.3013

Opening hours:

Monday-Friday: 6:00 am – 9:00 pm



## Covrigaria Maria

Fresh baked goods

Address: Calea Armatei Romane, Carei, 445100

Telephone: +40 740 013 485

GPS coordinates: 47 40.8311 022 28.2420

Opening hours: no information



#### **Crama Murfatlar Wine Store**

The best range of wines in Nagykároly.

Address: Calea Mihai Viteazul 15, Carei 445100

Telephone: +40 745 990 375

GPS coordinates: 47 41.0085 022 28.4702

Opening hours:

Monday-Friday: 9:00 am - 5:00 pm

Saturday: 9:00 am – 2:00 pm



## **CBA Supermarket**

Grocery and household goods.

Address: Strada Independenței, Carei 445100, Romania

GPS coordinates: 47 41.3637 022 27.8147

Opening hours:

Monday-Saturday: 6:00 am – 9:00 pm

Sunday: 8:00 am – 8:00 pm





#### **Unicarm Supermarket**

A wide range of selection from foodstuffs to consumer durables.

Address: Str. Horea bloc 4 - Carei

GPS coordinates: 47 40.9997 022 28.5734

Opening hours:

Monday-Friday: 6:00 am - 10:00 pm

Saturday: 7:00 am – 5.30 pm



# Greengrocer

Fresh vegetables and fruits

Address: Strada Platanilor, Carei 445100 GPS coordinates: 47 40.9953 022 28.3044

Opening hours: no information



## **Unicarm ABC Grocery Store**

Full-scale grocery supply.

Address: Strada 1 Decembrie 1918, Carei 445100

GPS coordinates: 47 41.1266 022 27.9833

Opening hours:

Monday-Friday: 6:00 am – 10:00 pm

Saturday: 7:30 am – 6:00 pm



## Fornetti bakery

Fresh-baked pastries and coffee.

Address: Strada Iuliu Maniu, Carei 445100, Romania

GPS coordinates: 47 41.3444 022 27.7859

Opening hours: no information



## Magvacom (Butcher's Shop)

Meat and butcher products, dry goods.

Address: Piața Avram Iancu 3, Carei 445100 GPS coordinates: 47 41.0081 022 28.2044

Opening hours:

Monday-Friday: 8:00 am – 4.00 pm

Saturday: 7:00 am – 2:00 pm



#### Zoli Husi Butcher's Shop

Meat and butcher products, dry goods. GPS coordinates: 47 40.8194 022 28.2450

Opening hours:

Monday-Friday: 8:00 am – 5:00 pm

Saturday: 8:00 am – 2:00 pm





#### **Kaufland Supermarket**

A wide range of selection from foodstuffs to consumer durables.

Address: Calea Mihai Viteazul 16, Carei 445100,

Telephone: +40 800 080 888

GPS coordinates: 47 40.9584 022 28.4476

Opening hours:

Monday-Saturday: 8:00 am – 9:00 pm

Sunday: 8:00 am - 6:00 pm



#### **EDEX Supermarket**

A wide range of selection from foodstuffs to consumer durables.

Address: Calea Armatei Române, Carei 445100

Telephone: +40 744 578 893

GPS coordinates: 47 40.8860 022 28.2266

Opening hours: Monday-Saturday: 7:00 am – 10:00 pm

Sunday: 8:00 am - 4:00 pm

#### Bagosi Fiúk Greengrocers

Fresh vegetables and fruits

Address: Strada Iuliu Maniu 4, Carei 445100 GPS coordinates: 47 41.3459 022 27.8058

Opening hours: no information



# 4 Bank branch offices

#### **UniCredit Bank**

Address: Calea Mihai Viteazul 27, Carei 445100, Romania

Telephone: +40 261 866 843

GPS coordinates: 47 41.0110 022 28.4183

Opening hours:

Monday-Friday: 9:00 am – 5:00 pm



#### Raiffeisen Bank - Western Union

Address: Strada 1 Decembrie 1918 19, Carei 445100

Telephone: +40 21 306 3002

GPS coordinates: 47 41.1982 022 27.8136

Opening hours:

Monday-Friday: 9:00 am - 5:00 pm



## Banca Transilvania

Address: Str. Mihai Viteazu, 14-16, Carei 445100

Telephone: +40 261 866 475

GPS coordinates: 47 41.0089 022 28.3997

Opening hours:

Monday-Friday: 9:00 am – 5:00 pm



#### Raiffeisen Bank

Address: Strada 1 Decembrie 1918 19, Carei 445100, Romania

Telephone: +40 21 306 3002

GPS coordinates: 47 41.1834 022 27.8238

Opening hours:

Monday-Friday: 9:00 am - 5:00 pm



#### **BRD Bank**

Address: Piața Avram Iancu Nr. 7-9, Etaj 1, Carei 445100 Telephone: +40 261 863 812

GPS coordinates: 47 41.0046 022 28.2351

Opening hours:

Monday-Friday: 9:00 am – 12:45 pm and 1:00 – 4:45 pm



#### **BCR Bank**

Address: Strada Ștefan Vonhaz 6, Carei 445100

Telephone:-

GPS coordinates: 47 41.1420 022 27.9311

Opening hours:

Monday-Friday: 9:00 am – 4:00 pm



## 5 ATMs

#### **BRD**

Address: Strada Independenței, Carei 445100, Romania

Telephone: +40 261 866 171

GPS coordinates: 47 41.3660 022 27.8161



#### Raiffeisen Bank

Address: Calea Armatei Române 15, Carei 445100, Romania

Telephone: +40 21 306 3002

GPS coordinates: 47 40.9082 022 28.2138



#### BT ATM

GPS coordinates: 47 40.8127 022 28.2374



#### **Euronet Worldwide ATM**

Address: Calea Mihai Viteazul 27, Carei 445100

GPS coordinates: 47 41.0090 022 28.3586



#### Garanti Bank ATM

Address: 1 Calea Mihai Viteazul, Carei 445100 GPS coordinates: 47 41.0161 022 28.3338



# **6 Currency Exchange Office**

## **Currency Exchange Office**

Address: Str. 1 Decembrie1918, Carei 445100 GPS coordinates: 47 41.0548 022 28.1413

Opening hours:

Monday-Friday: 9:00 am – 5:00 pm

Saturday: 9:00 am - 2:00 pm



#### **Currency Exchange Office**

Address: Strada Vasile Lucaciu 4, Carei 445100

GPS coordinates: 47 41.0565 022 28.1682

Opening hours:

Monday-Sunday: 7:00 am – 10:00 pm

Saturday: 9:00 am – 2:00 pm



#### **BSG** Amanet and Exchange

Address: Piața Avram Iancu Nr. 3, Carei 445100

Telephone: +40 751 220 650

GPS coordinates: 47 41.0057 022 28.2083

Opening hours:

Monday-Friday: 8:00 am – 8:00 pm

Saturday: 8:00 am - 4:00 pm



## **Sferleleu Currency Exchange Office**

Address: Strada Corneliu Coposu, Carei 445100 GPS coordinates: 47 41.0215 022 28.3250

Opening hours:

Monday-Friday: 7:00 am – 10:00 pm



## **Marius Currency Exchange Office**

Address: 8 Calea Mihai Viteazul, Carei 445100 GPS coordinates: 47 41.0090 022 28.3588

Opening hours:

Monday-Friday: 9:00 am – 5:00 pm

Saturday: 9:00 am – 2:00 pm



## 7 Pharmacies

### **Farmacia Hepites Pharmacy**

Address: Strada Kölcsey Ferenc 4-16, Carei 445100

Telephone: +40 744 666 061

GPS coordinates: 47 41.2042 022 27.8376

Opening hours:

Monday-Friday: 8:00 am – 6:00 pm

Saturday: 9:00 am - 2:00 pm



## SC Fareaceutica Galenus SAb (Farmacieveterinară) Pharmacy

Address: Piața Avram Iancu, Carei 445100 GPS coordinates: 47 41.0137 022 28.3097

Opening hours:

Monday-Friday: 8:00 am – 8:00 pm

Saturday: 8:00 am – 2:30 pm



# Primula Pharmacy

GPS coordinates: 47 40.8235 022 28.2431

Opening hours:

Monday-Friday: 8:00 am – 6:00 pm Saturday-Sunday: 9:00 am – 2:00 pm



## **Catena Pharmacy**

Address: Strada Ignişului 3-1, Carei 445100

Telephone: +40 743 004 611

GPS coordinates: 47 40.8076 022 28.2504

Opening hours:

Monday-Friday: 8:00 am – 8:00 pm

Saturday: 9:00 am – 3:00 pm Sunday: 9:00 am – 2:00 pm



## **Catena Pharmacy**

Address: Calea Mihai Viteazul 3, Carei 445100,

GPS coordinates: 47 41.0108 022 28.3500

Opening hours:

Monday-Friday: 8:00 am - 8:00 pm Saturday-Sunday: 8:30 am - 2:00 pm



## **Nordpharm Pharmacy**

Address: 10 Piața Avram Iancu, Carei 445100 GPS coordinates: 47 41.0083 022 28.2024

Opening hours:

Monday-Friday: 8:00 am – 8:00 pm

Saturday: 8:00 am – 2:00 pm



#### Farmacia DIGITALIS Pharmacy

Address: 10 Ignișului utca, Carei 445100, Romania

Telephone: +40 741 150 069

GPS coordinates: 47 40.7845 022 28.1539

Opening hours:

Monday-Saturday: 8:00 am – 9:00 pm



# 7 Doctor's Offices, Medical On-call Services

Nagykároly Health Centre and Hospital

Address: Bulevardul 25 Octombrie 25, Carei 445100

Telephone: +40 261 863 101

GPS coordinates: 47 40.8903 022 27.8865



#### **Dentist's Office**

Address: Strada Independenței NR 3/1., Carei 445100

Telephone: 0740-539-838

GPS coordinates: 47 41.3710 022 27.7952

Opening hours:

Monday-Friday: 9:30 am – 6:30 pm



# 8 Miscellaneous

# **Bicycle Repair Shop**

Address: 2 Str. Cosbuc, Carei 445100, GPS coordinates: 47 41.1828 022 27.8246

Opening hours:

Monday-Friday: 9:00 am – 4:00 pm

